HUNTERSVILLE MARKET HUNTERSVILLE, NC





MEREDITH RICHMOND 980-260-2772
MLR@CAMBRIDGEPROP.COM

AVAILABLE FOR LEASE

Medical Office Space 1,500 - 10,010sf

Eastfield Road & Prosperity Church Road

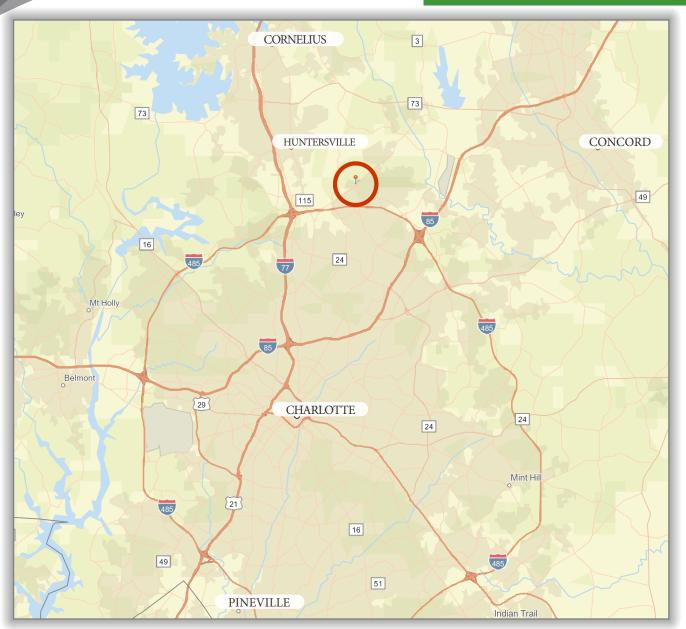


cambridgeprop.com

Exceptional Development Since 1990



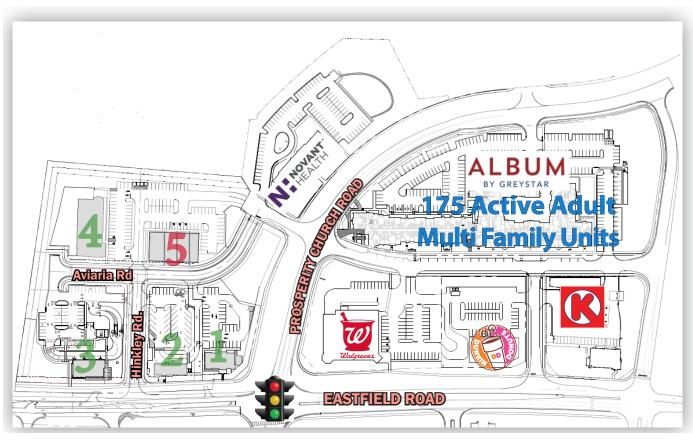
LOCATION MAP



Exceptional Development Since 1990



OVERALL SITE PLAN



PARCEL INFORMATION

	PARCEL 1 (Available)	±0.7AC
	Retail w/Drive-Thru	2,500sf

PARCEL	2 (Available)	±0.7AC
Retail	Outparcel	

PARCEL 3 (Available)	±1.5AC
Retail Outparcel	

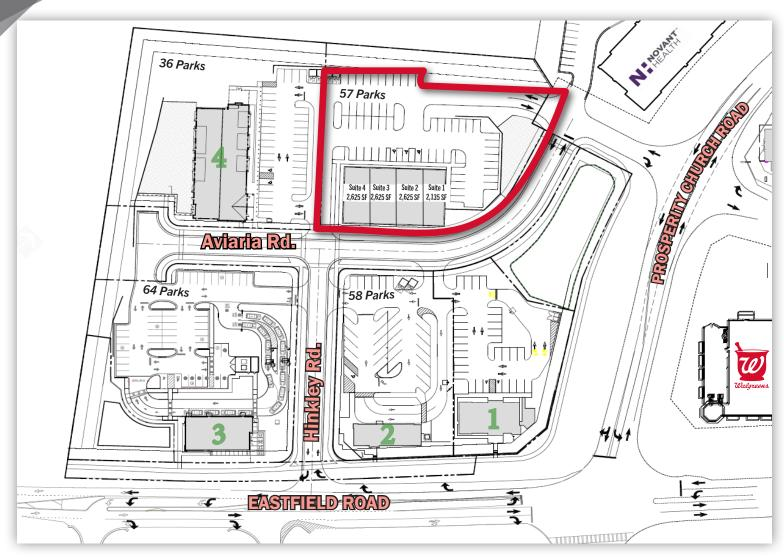
PARCEL 4 (Available)	±1.5 AC
Davcare	15,000SF

PARCEL 5	*1.4AC
Medical Office	10,010sf





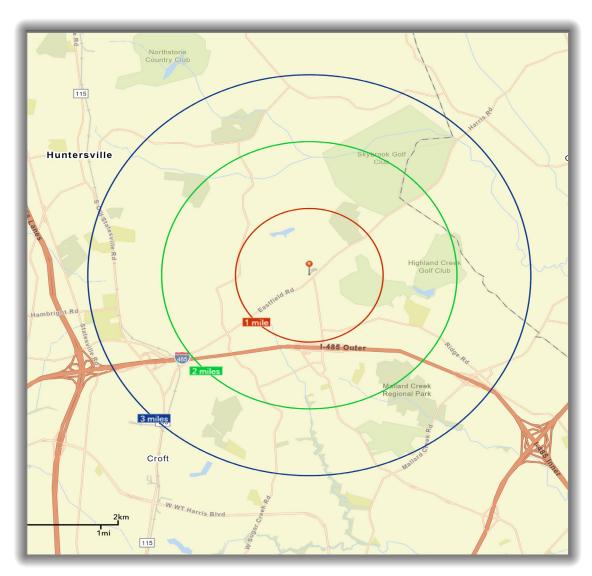
SITE PLAN



*Demising walls are not final and subject to change



DEMOGRAPHIC PROFILE



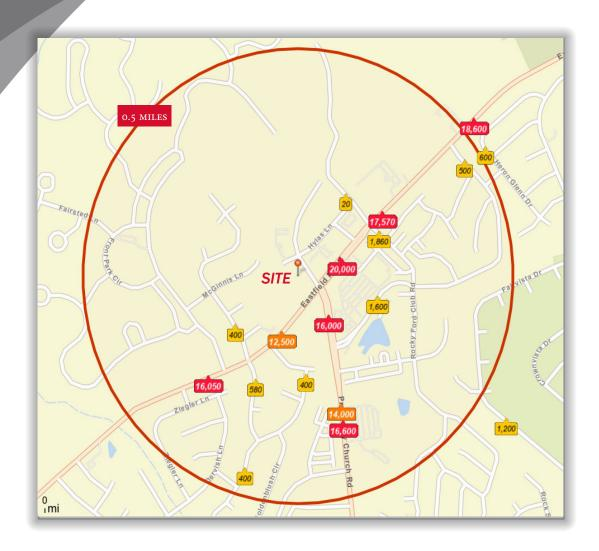
STUDY AREA: Radii	1 Mile	2 Miles	3 Miles
Population 2028 Forecast	8,882	26,053	62,632
Population 2023 Projection	8,693	24,863	58,108
Per Capita Income 2028 Forecast	\$54,658	\$54,595	\$57,827
Per Capita Income 2023 Projection	\$46,471	\$46,278	\$49,482
Median HH Income 2028 Forecast	\$103,080	\$103,438	\$114,394
Median HH Income 2023 Projection	\$89,662	\$89,887	\$102,026

 $POPULATION\ SOURCE:\ US\ Census\ Bureau.\ Esri\ forecasts\ for\ 2023\ and\ 2028.\ Esri\ converted\ Census\ 2010\ into\ 2020\ geography\ and\ Census\ 2020\ data.\ Prepared\ 11/1/2023$





TRAFFIC PROFILE



TRAFFIC COUNTS	
Eastfield Road (At Site)	20,000 AADT
Eastfield Road (0.13 miles SW of Site)	12,500 AADT
Eastfield Road (0.04 miles NW of Site)	17,570 AADT
Prosperity Church Road (0.11 miles SE of Site)	16,000 AADT

SOURCE: 2023 © Kalibrate Technologies Q3 2023 | Prepared 11/6/2023